

## mzabdullah · Registered

Joined Feb 1, 2009 · 97 Posts

#5,099 · Sep 28, 2017

Thanks pseudanon for the enlightening article. Damansara already existed in Swettenham's sketch. BUT may I know where Damansara exactly was originally on today's map?

#### pseudanon said: ①

Swettenham's 1st visit to KL in 1872,

"With the exception of the Capitan's house, Kuala Lumpur consisted of two rows of adobe-built hovels thatched with palm leaves and earth flooring, some of them unoccupied. I wandered round and went into an empty hut and found a dead Chinese, with a bullet hole in his chest."

Click to expand...

### My photo gallery | My blog on Malaysian heritage buildings

Reply

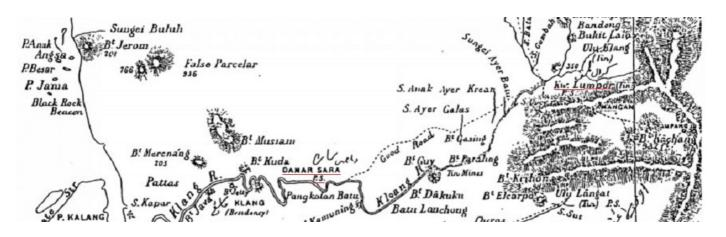


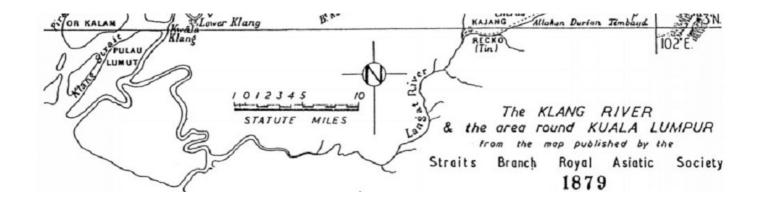
## **pseudanon** · Registered

Joined Jul 2, 2017 · 278 Posts

#5,100 · Sep 28, 2017 (Edited)

 $\wedge \wedge$ 



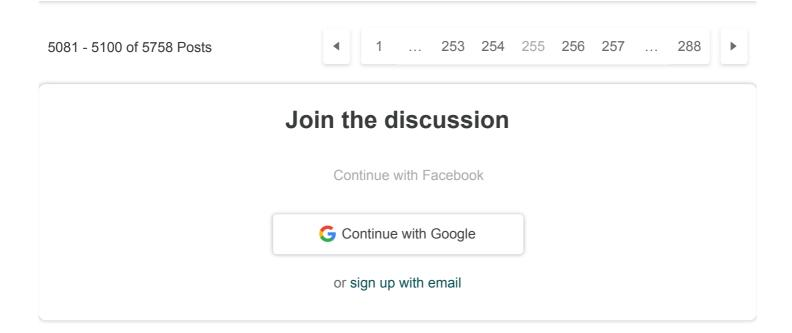


The area known as "Damansara" back then seems to be in the present-day Shah Alam, specifically the area around Damar Sara Police Station by the Klang River in the map, which was also called the landing

Transport by boats ended at the landing place and from there on by Damansara Road (the Good Road in

the map) to KL.

. તેમજુરું આપી મુક્તિ કાર્ય કાર્ય છે. Was any brick kilns, Brickfields' name was Batu Lima Blas (Damansara Road). Reply



# **Recommended Reading**

Classical Karachi - Pre & Post Independence (1947)

Landscapes and Historical Sites







swerveut · updated Nov 9, 2018

## Colonial Architecture In Malaysia

Architecture